

City of Burnaby WEB GIS Presentation

URISA BC Seminar
Nov 26, 2002
City of Burnaby
Brian Sameshima
Chief Information Officer



Agenda

- Overview
- Objectives
- Project Phases
- Futures
- Demonstration



Project Overview

- Phase 1: "Proof of Concept"
- Phase 2: City Wide rollout
- Phase 3: Internet rollout



Project Objectives

- Cost effective, Web browser access
- Phased development



Project Phase 1

- Dec 2000
- Build a link between mapping & property
- Synchronize mapping & property link
- Web GIS technology



Project Phase 2

- Dec 2001
- Delivery to all staff



Project Phase 3

- Oct 2002
- Delivery to the Internet

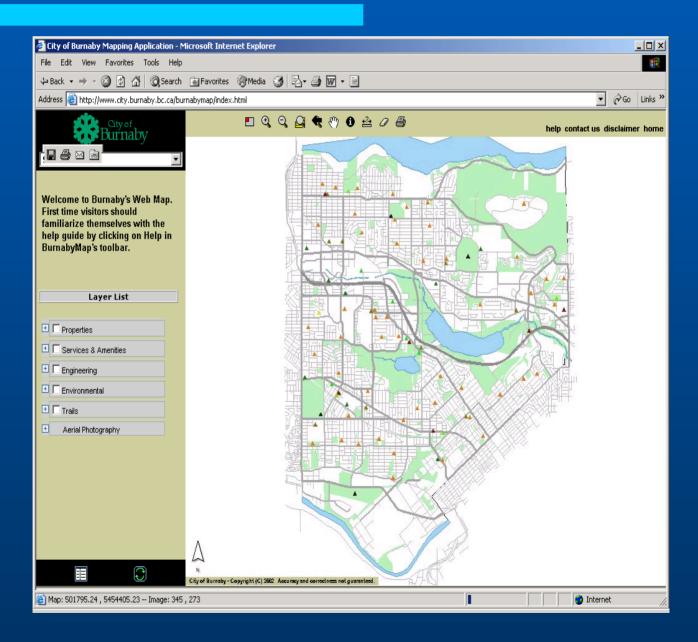


Futures

- Expand existing system
- Sell or give map data to customers
- Join the ICIS to provide data

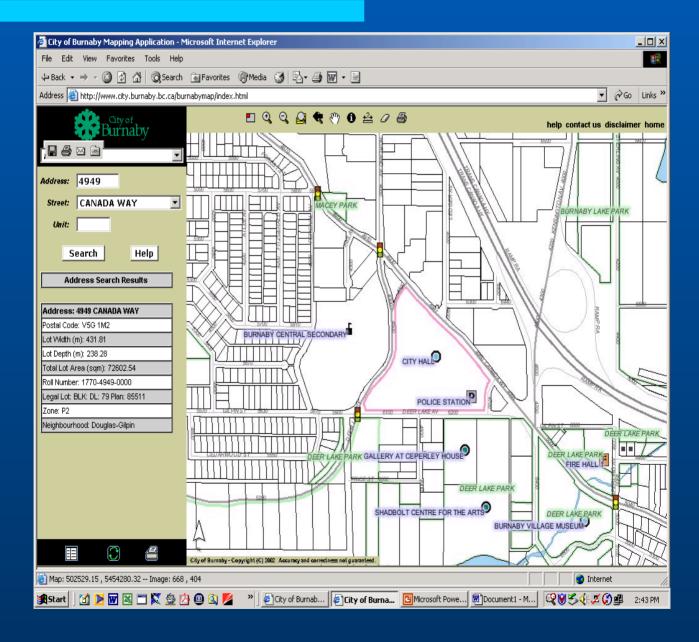


www.city.burnaby.bc .ca/burnabymap/



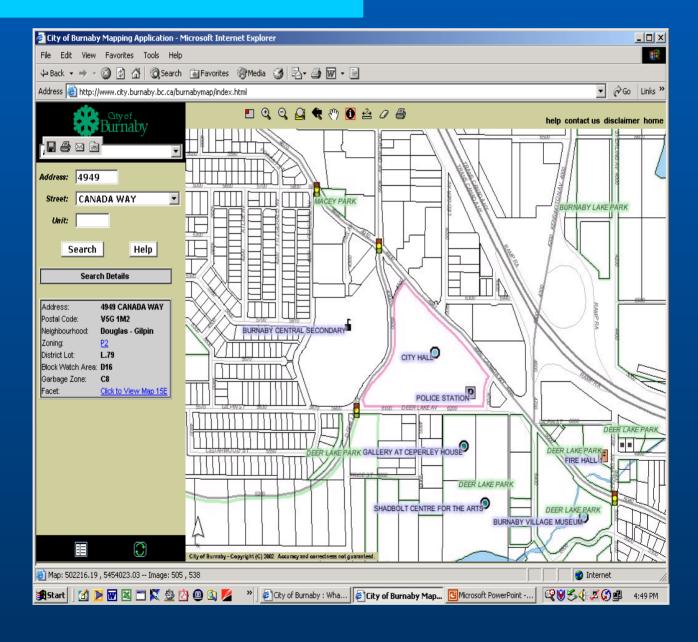


Search by address



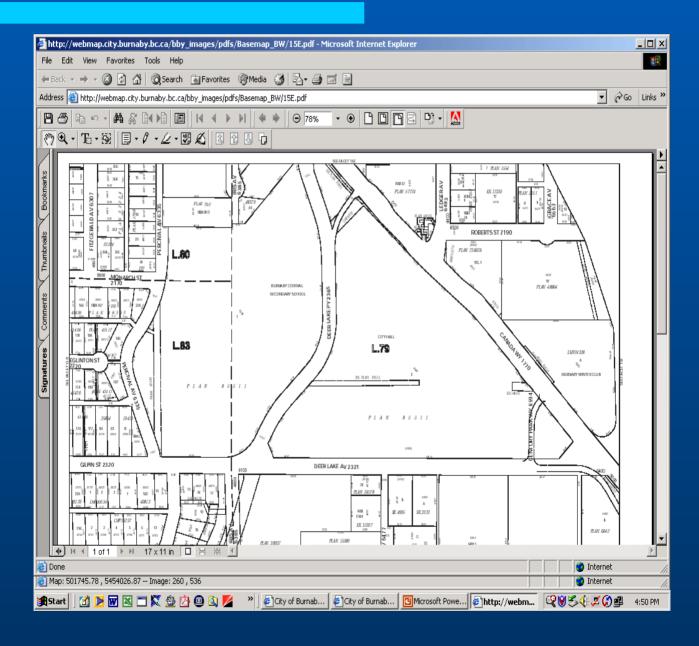


Identify button



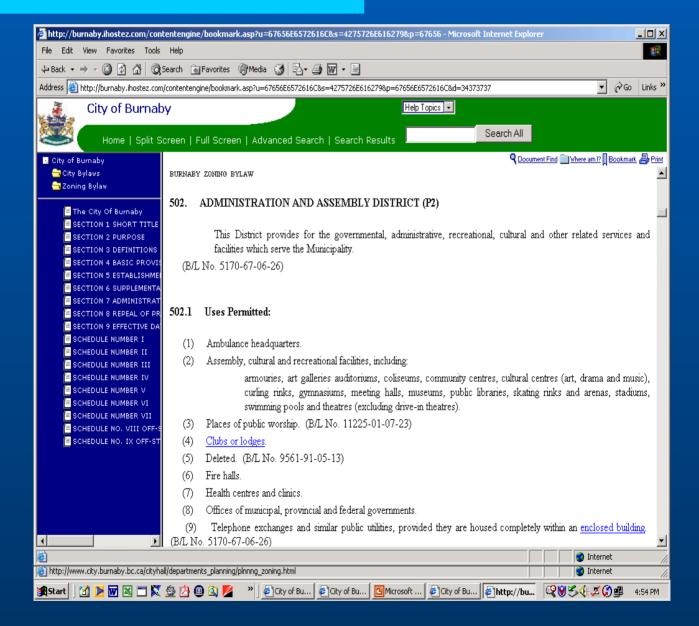


Facet books



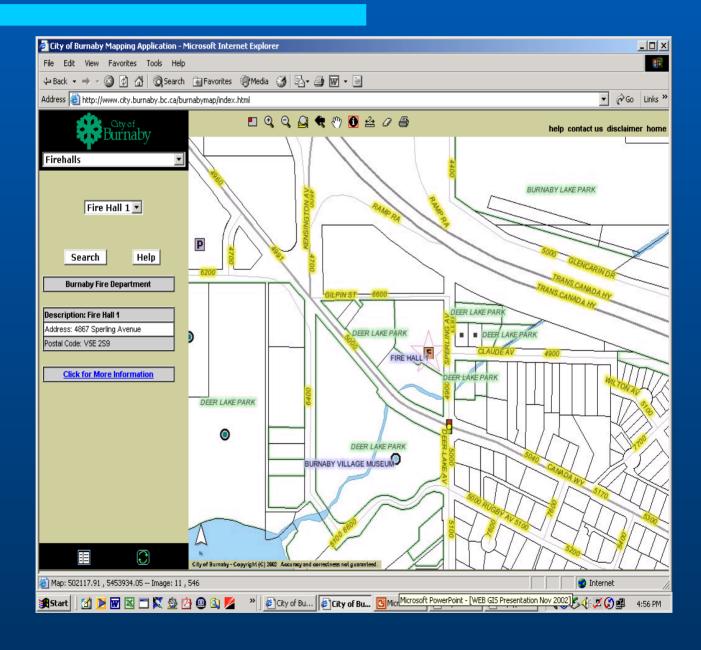


P2 Zoning



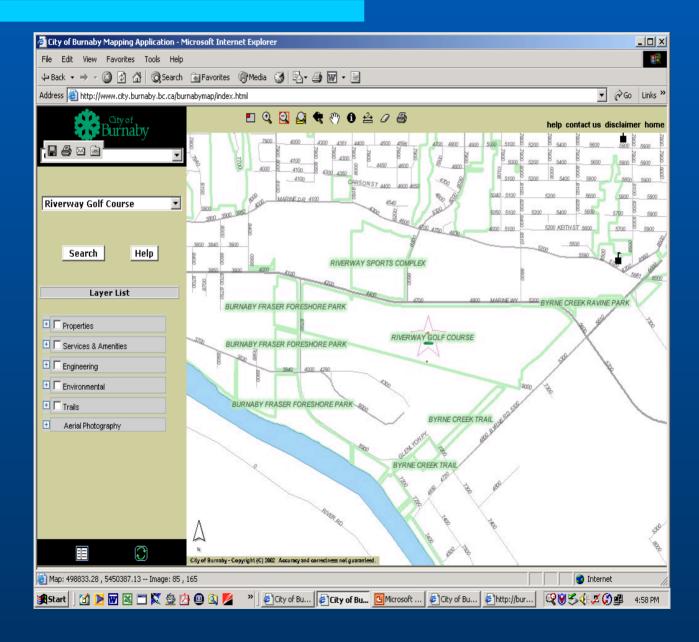


Search by places – Firehall #1



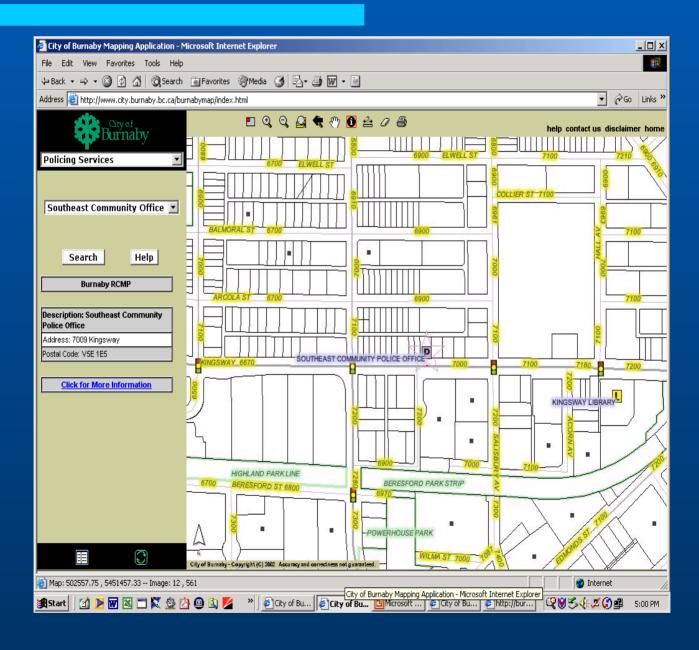


Golf Courses – Riverway



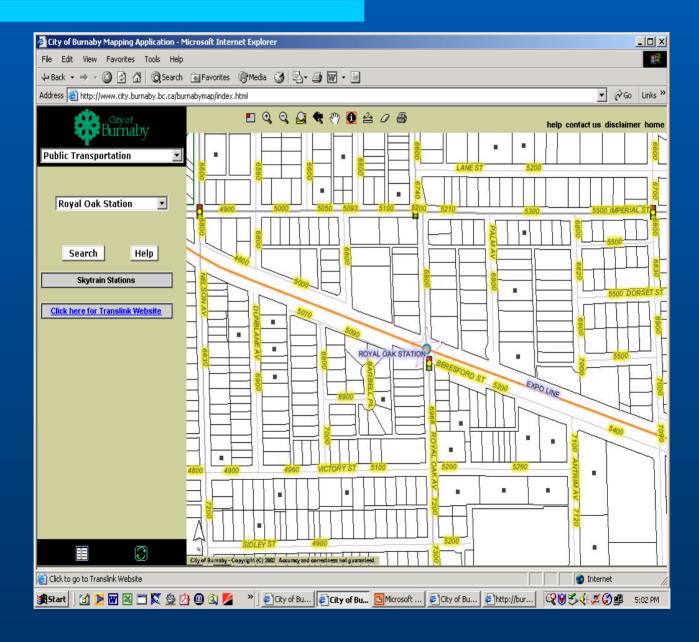


Police – SE Community Police



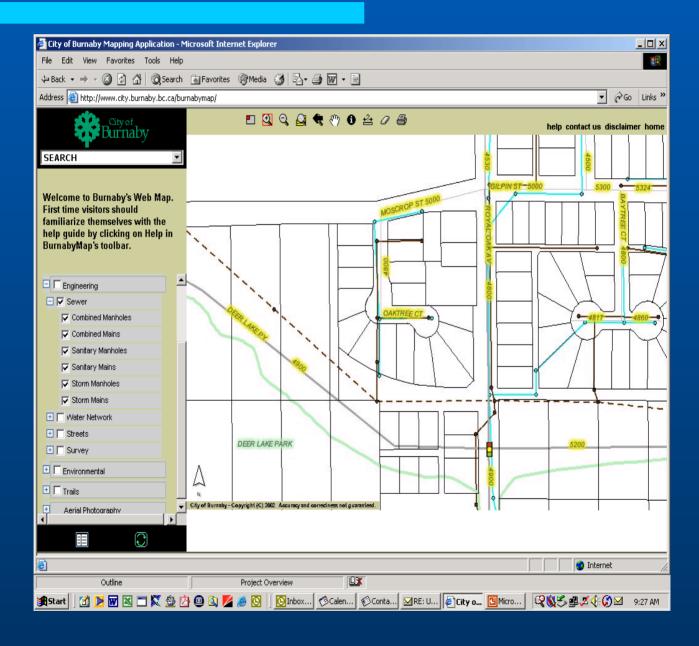


Translink – Royal Oak Station



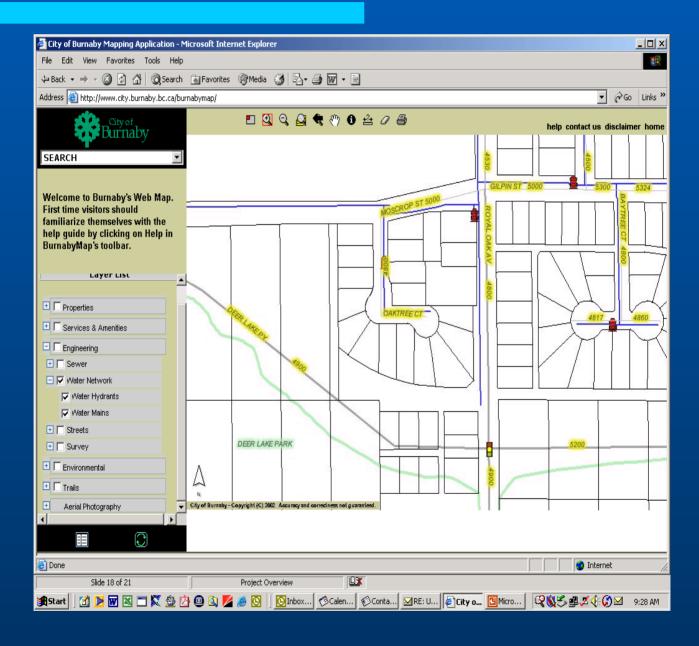


Eng Services - Sewer



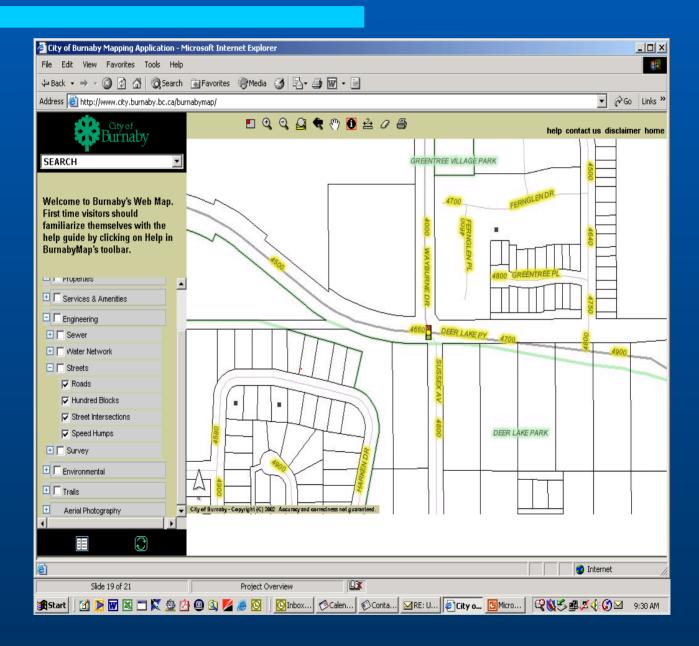


Eng Services - Water



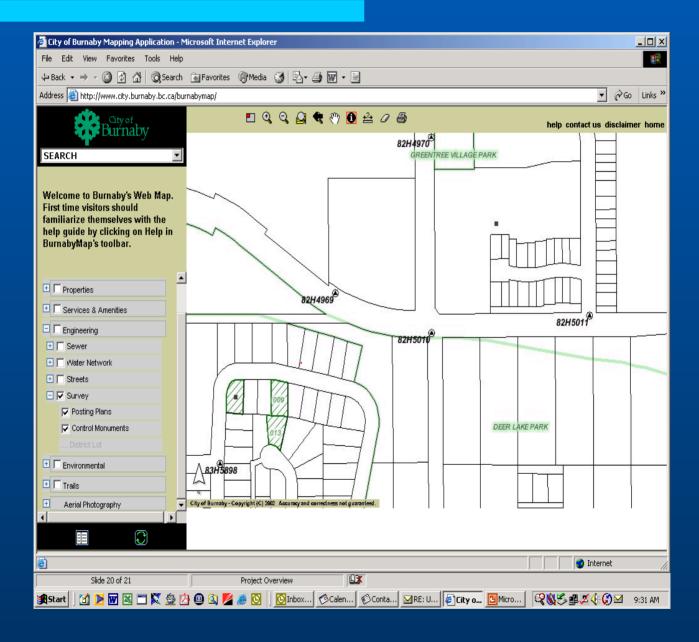


Eng Services - Streets



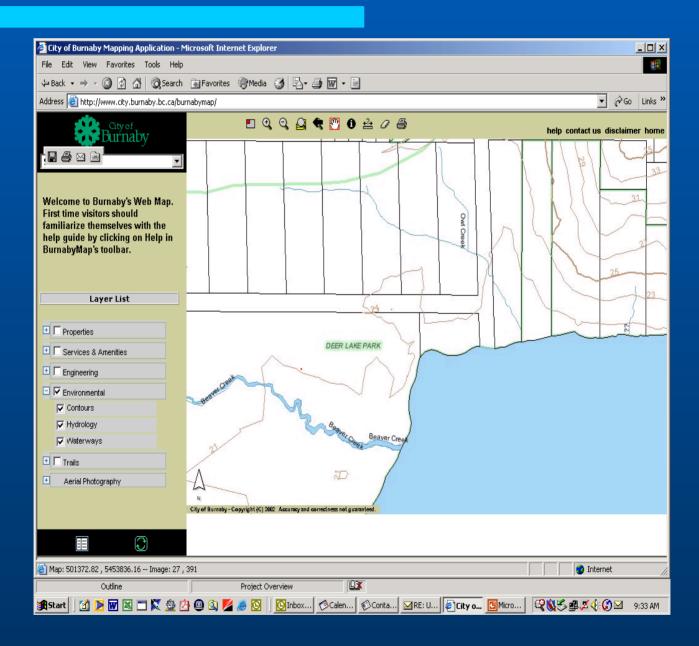


Eng Services – Survey



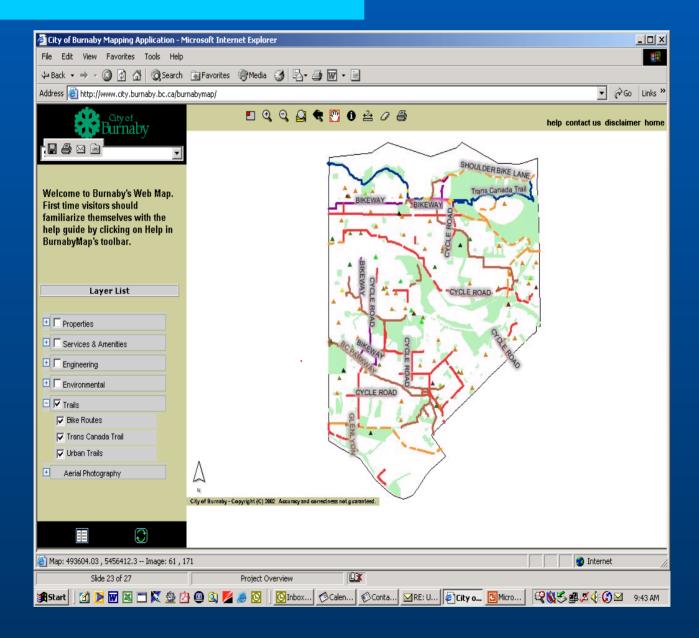


Environmental



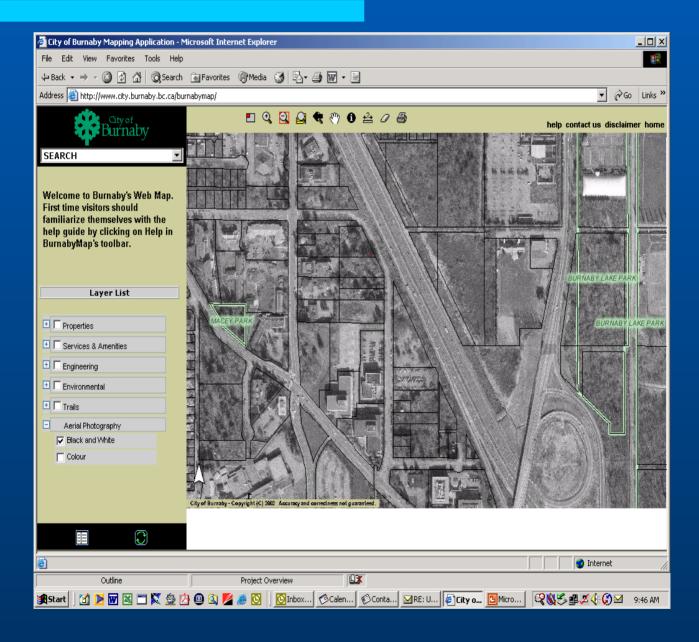


Trails





Aerial Photo- B&W



11/30/2002 24



Aerial Photo - Colour

